

TOPEX/Poseidon MGDR Quality Assessment Report

Cycle 418

19-01-2004 28-01-2004

Prepared by :	C. Schgounn, CLS	
	G. Pontonnier, CLS	
	M. Ablain, CLS	
Accepted by :	J. Dorandeu, CLS	
Quality visa :	M. Destouesse, CLS	
Approved by :	N. Picot, CNES	







SALP-RP-P2-EX-21120-CLS418 Edition 01.0, March 2004

1 Introduction. Document overview

The purpose of this document is to report the major features of the data quality from the Topex/Poseidon mission. The document is associated with data dissemination on a cycle by cycle basis.

The objectives of this document are :

To provide a data quality assessment To provide users with necessary information for data processing

To report any change likely to impact data quality at any level, from instrument status to software configuration

To present the major useful results for the current cycle

It is divided into the following topics:

Cycle overview CALVAL main results

2 Cycle overview

2.1 Cycle quality and performances

Data quality for this cycle appears to be nominal. For this cycle, the crossover standard deviation is 6.06 cm rms, and the standard deviation of Sea Level Anomalies (SLA) relative to a Mean Sea Surface is 9.41 cm.

2.2 Warnings and recommendations

- Missing measurements :
 - There is a lot of data gaps due to tape recorder anomalies, especially in the Indian Ocean, in the South Pacific Ocean close to the South and Central America coasts and below the Groenland coasts.
 - Pass 001 and a large part of pass 241 are missing from current data set. No information allows to explain this anomaly.
- Doris ionospheric correction :

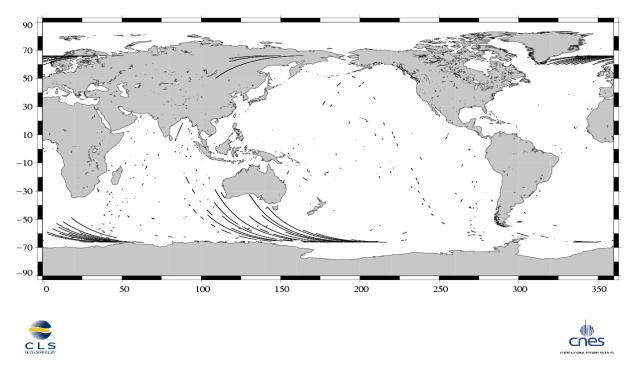
The DORIS instrument experienced an incident on 28, January 2004, therefore there is no DORIS data available from pass 233 to the end of the cycle. Only bent ionospheric correction is available during this period.

• Measurements edited by the TMR parameters :

The following anomalies are explained by the problems in the interpolation of the TMR parameters due to tape recorder failures :

- 3.95% of the measurements are removed by the TMR correction criterion (see the following figure).
- Some measurements have radiometer earth flag set to valid over earth. A new criterion has been added to the editing procedure to remove all these measurements (see **Editing**).

Edited parameter : Radiometer wet tropospheric correction T/P Cycle 418 (19/01/2004 / 28/01/2004)



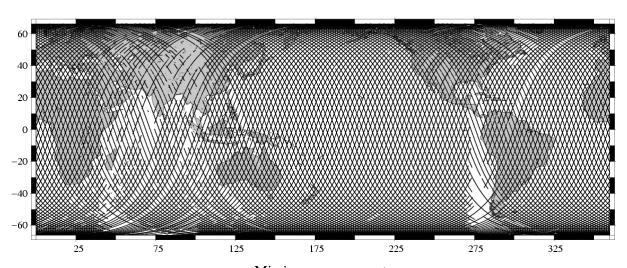
3 CALVAL main results

This section presents results that illustrate data quality during this cycle. These verification products are produced operationally so that they allow systematic monitoring of the main relevant parameters.

3.1 Missing measurements

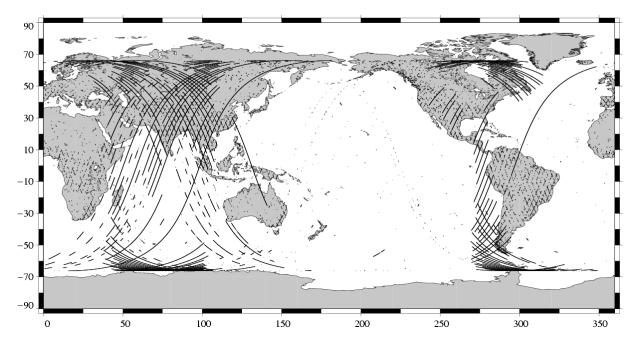
701437 altimeter measurements are present, and 93052 are missing.

The map below shows all the available measurements for this cycle and illustrates the tape recorder problems. The latter figure shows missing 1Hz measurements in the GDRs, with respect to a 1 Hz sampling of a nominal repeat track.



Available measurements TOPEX Cycle 418 (19/01/2004 / 28/01/2004)

Missing measurements TOPEX/Poseidon Cycle 418 (19/01/2004 / 28/01/2004)



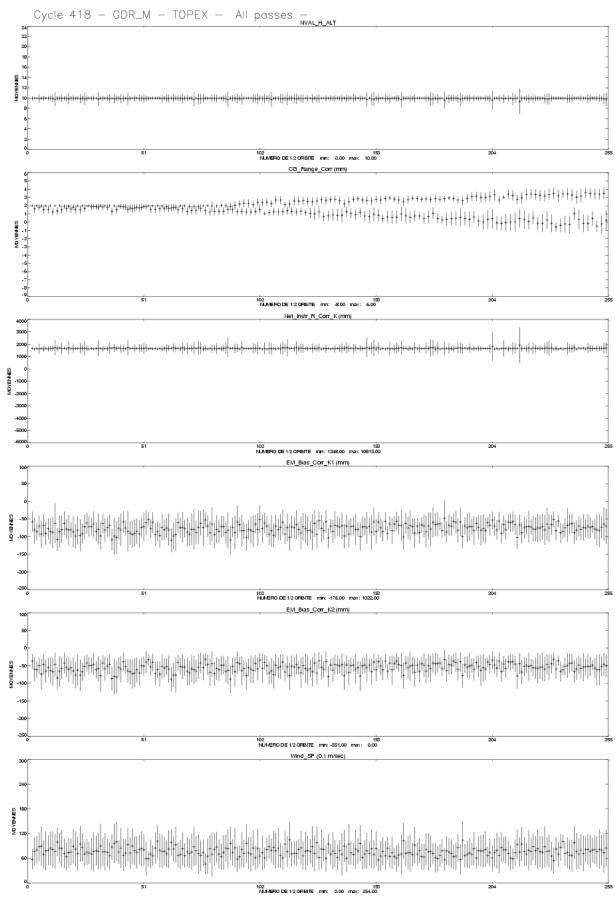
TOPEX/Poseidon GDR Quality Assessment Report **Cycle 418** 19-01-2004 28-01-2004 SALP-RP-P2-EX-21072-CLS418

3.2 M-GDR quality flags

The following table indicates the percentage of measurements for which those flags are set.

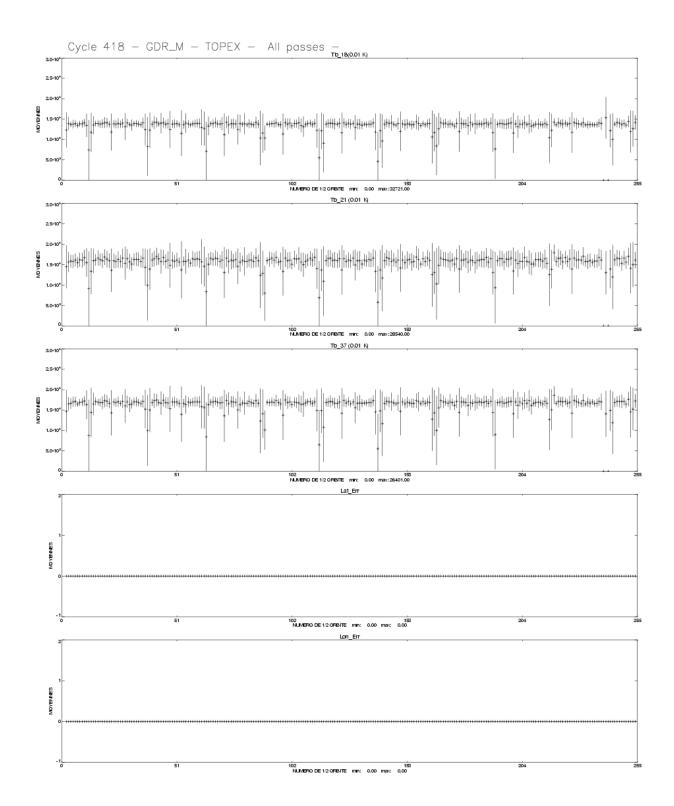
Name	Descrition	% bad
Geo_Bad_1	altimeter land flag	26.64
Geo_Bad_1	ice flag	3.24
Geo_Bad_1	radiometer land flag	28.50
Alt_Bad_1	conditions 1 altimeter	4.63
Alt_Bad_2	conditions 2 altimeter	4.53
Geo_Bad_2	rain (liquid water in excess)	6.96
Geo_Bad_2	less than 4 points for CSR3.0 tide calculation	0.33
Geo_Bad_2	less than 4 points for FES95.2.1 tide calculation	2.43
TOPEX	TOPEX not valid	0.00
TMR	TMR not valid	0.00
TMR_Bad	Brightness temperatures not valid	5.12
DORIS	DORIS not valid	0.00

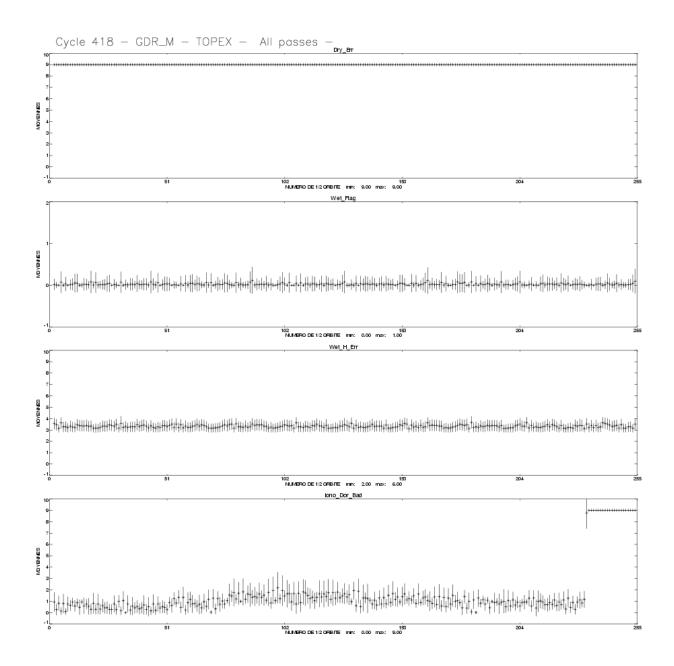
3.3 M-GDR parameter plots

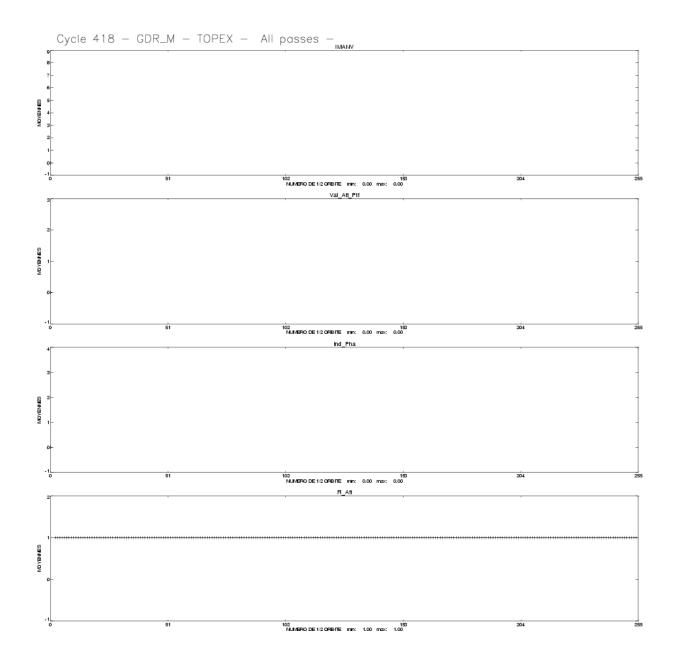


TOPEX/Poseidon GDR Quality Assessment Report **Cycle 418** 19-01-2004 28-01-2004 SALP-RP-P2-EX-21072-CLS418

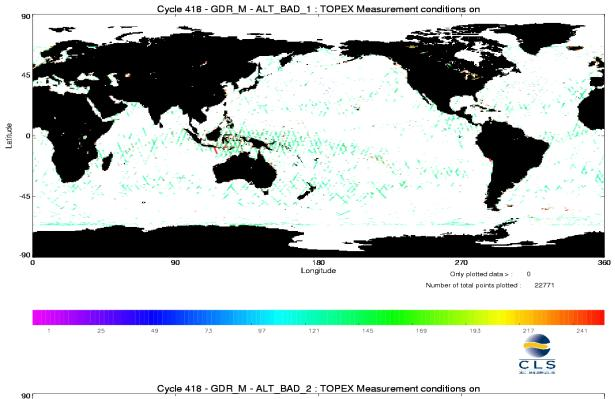
Page 6

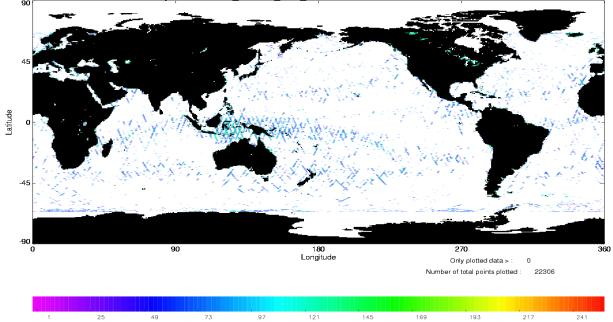




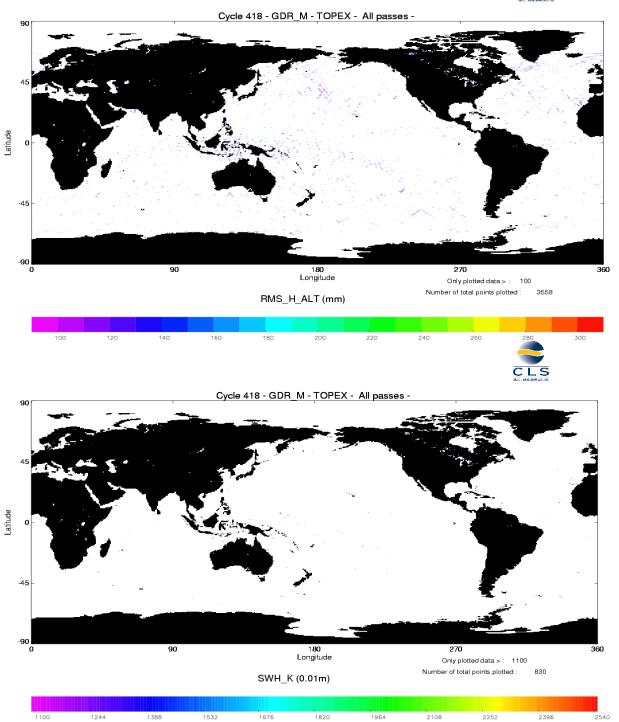




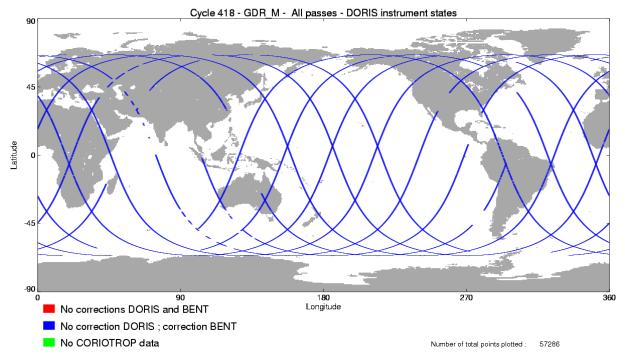












3.4 Editing

The following table gives for each tested parameter, minimum and maximum thresholds, the number and the percentage of points removed. As a comparison, the mean percentage over one year (1997) is also given.


There are problems in the interpolation of the TMR parameters since cycle 371 when there are missing measurements (tape recorder failures). These bad measurements are removed by the TMR correction criterion but some of them have been kept. Thus a new criterion has been added to the editing procedure since the cycle 376 to remove all the mesurements where the absolute value of the difference between the TMR correction and the ECMWF model wet tropospheric correction is greater than 20 cm.

Probably due to the interpolation problem with the TMR, some measurements have radiometer land flag unset over land. This has no impact on the valid data because these measurements have been edited by the altimetric parameter criteria. Nevertheless, this anomaly leads to wrong statistics of the edited measurements. Therefore a new criterion has been added in the editing procedure to remove all the measurements for which the radiometer land flag is set to ocean and the altimeter land flag is set to land.

The number and percentage of points removed by each criterion is given on the following table. Note that these statistics are obtained with measurements already edited for radiometer land flag (28.50 % of points removed) and ice flag (3.24 % of points removed).

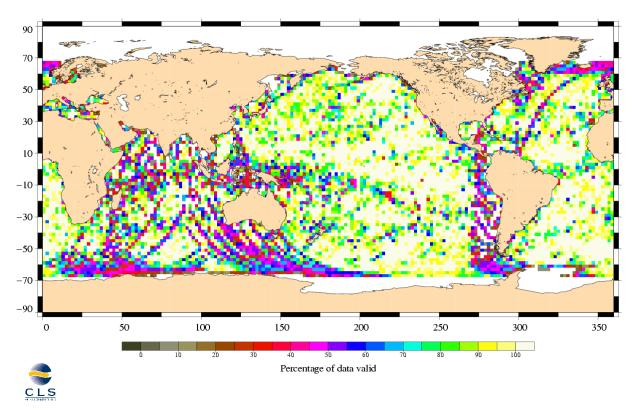
Parameters	Min	Max	Unit	Mean %	% removed
	Thres.	Thres.		removed in	
				1997	
Sea surface height	-130.000	100.000	m	1.37	0.16
Number of 20/10Hz valid points Po-	5.000	-		1.37	0.24
seidon/TOPEX					
Std. deviation of range	0.000	0.100	m	1.85	0.77
Off nadir angle from waveform	0.000	0.400	deg	1.36	3.38
Dry tropospheric correction	-2.500	-1.900	m	0.00	0.00
Invert barometer correction	-2.000	2.000	m	0.00	0.00
TMR wet tropospheric correction	-0.500	-0.001	m	0.34	3.95
Ionospheric correction (Posei-	-0.400	0.040	m	0.00	0.26
don:Doris, TOPEX:Dual)					
Significant wave height	0.000	11.000	m	1.46	0.08
Sea state Bias	-0.500	0.000	m	1.39	0.13
Backscatter coefficient	7.000	30.000	dB	1.44	0.13
Ocean tide height	-5.000	5.000	m	0.01	0.14
Earth tide	-1.000	1.000	m	0.00	0.00
Pole tide	-15.000	15.000	m	0.00	0.00
TMR and ECMWF tropospheric	-0.200	0.200	m	NaN	0.22
differences					
Spline fitting					0.01

The following three maps are complementary: they show respectively the removed, the selected measurements and the percentage of selected measurements in the editing procedure.

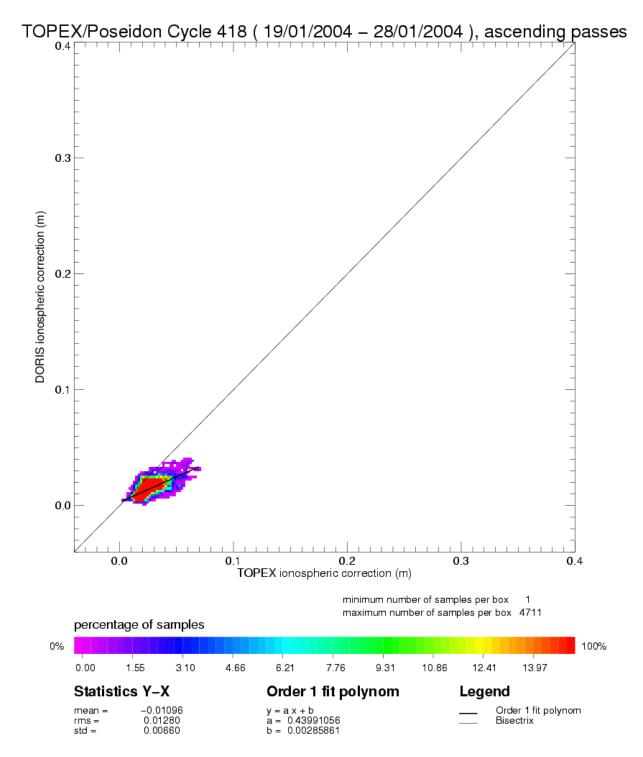


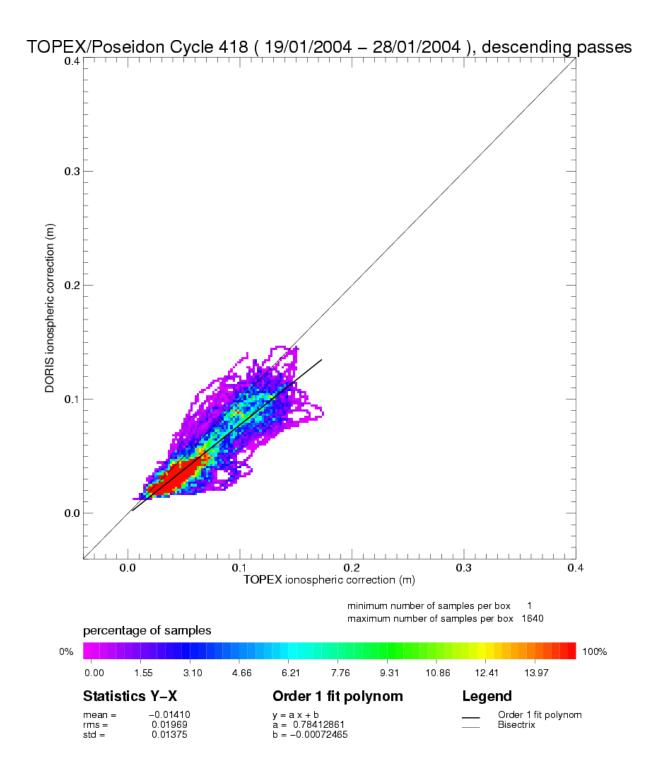
Valid data TOPEX/Poseidon Cycle 418 (19/01/2004 / 28/01/2004)

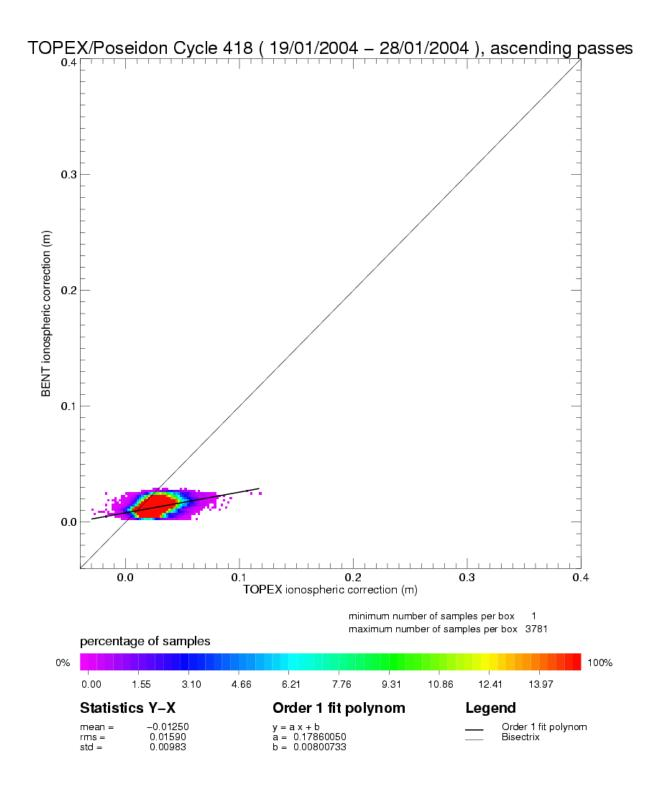
Percentage of valid data relative to the nominal pass TOPEX/Poseidon Cycle 418 (19/01/2004 / 28/01/2004)

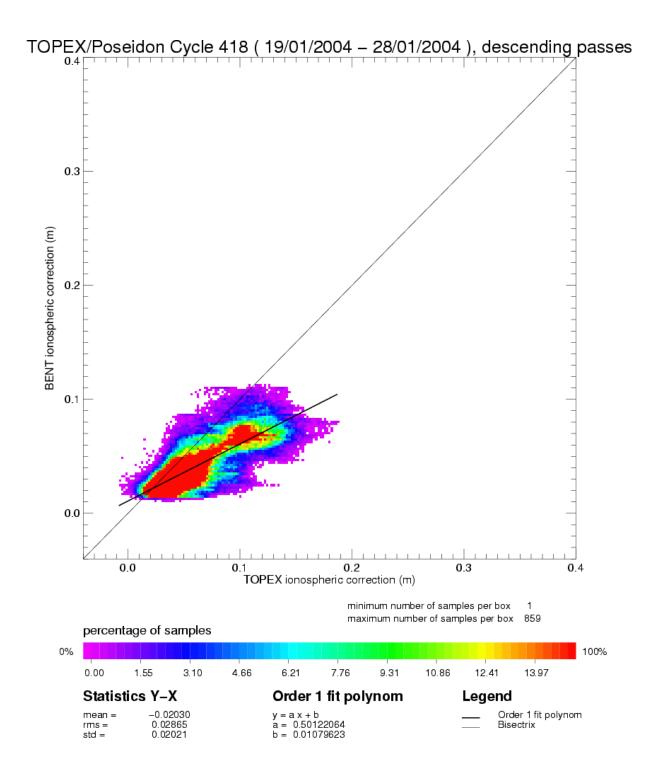


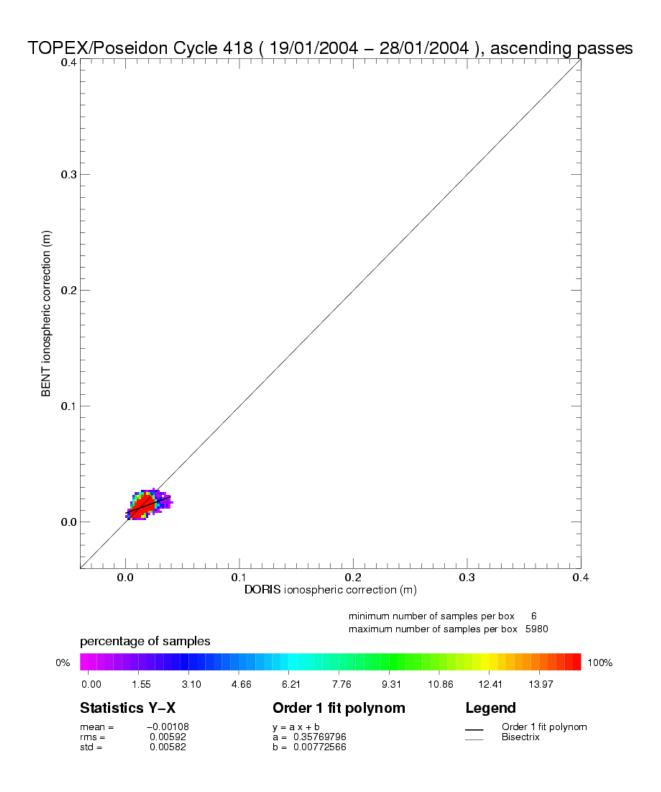
3.5 Ionospheric correction

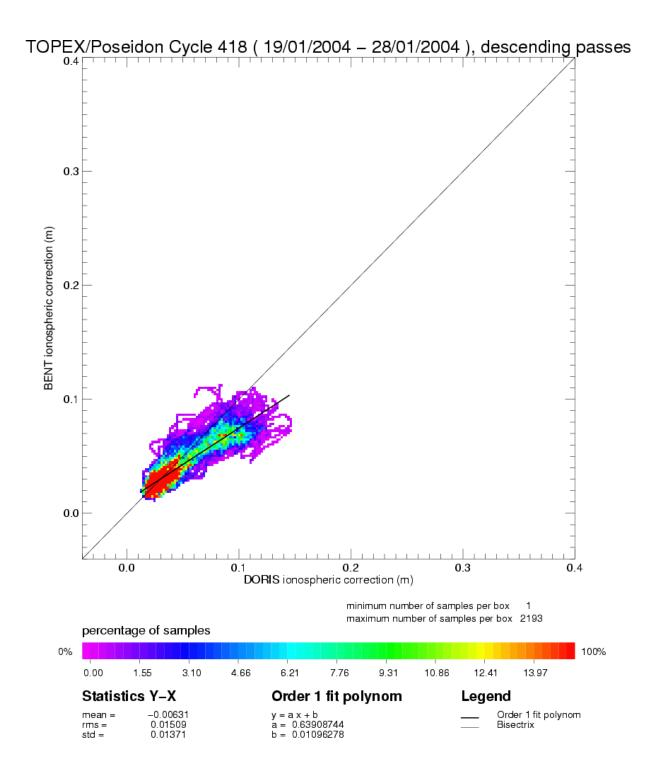


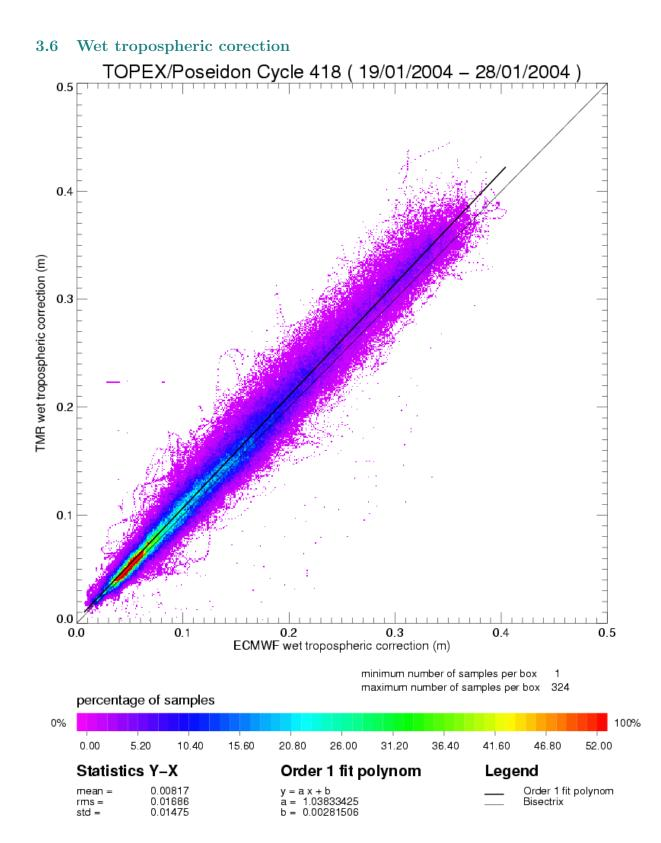




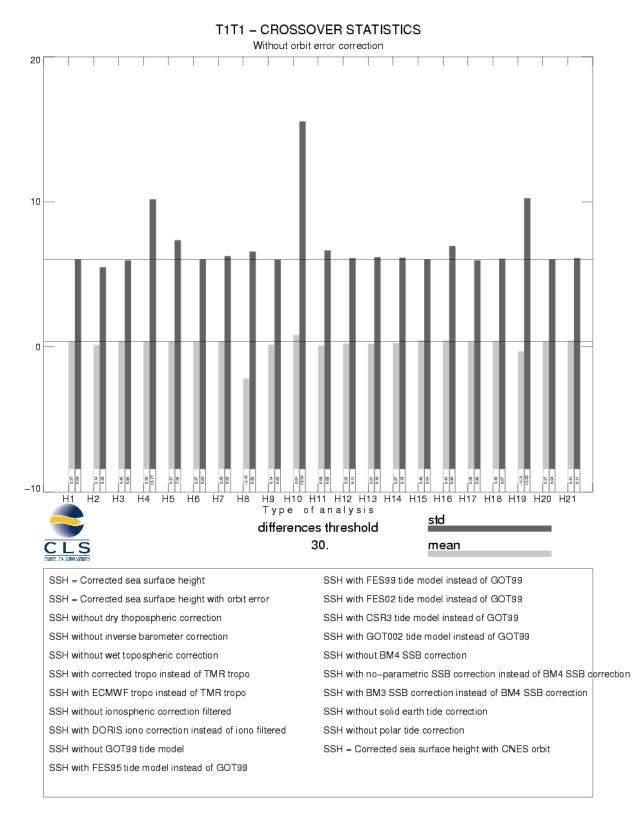


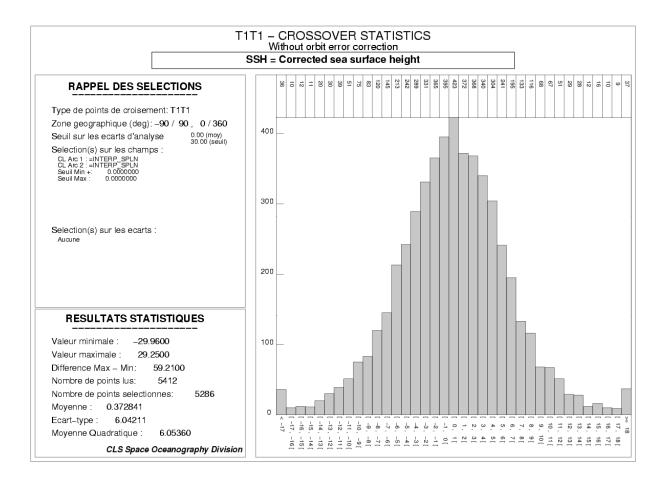


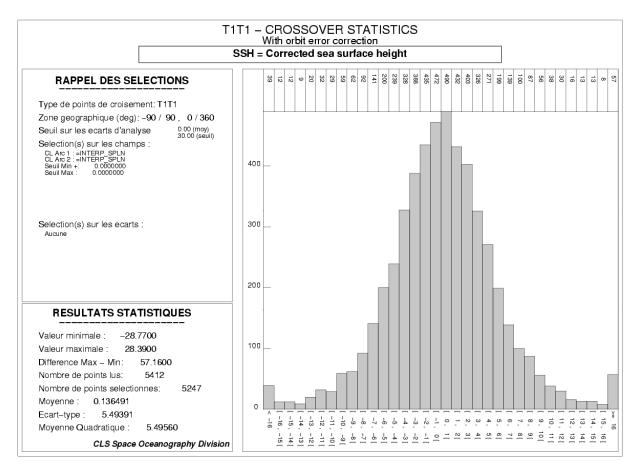


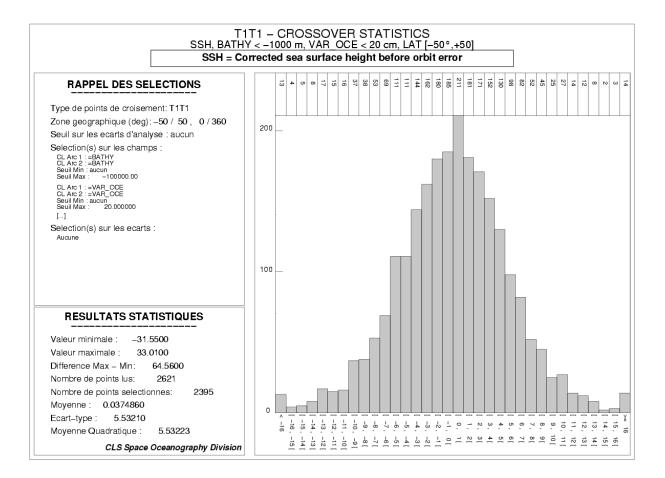


3.7 Crossover statistics



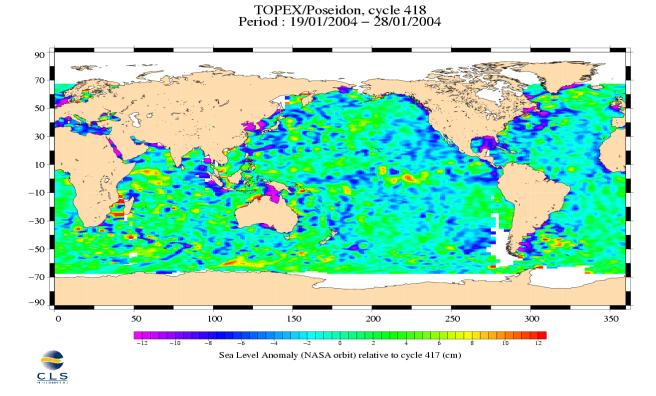




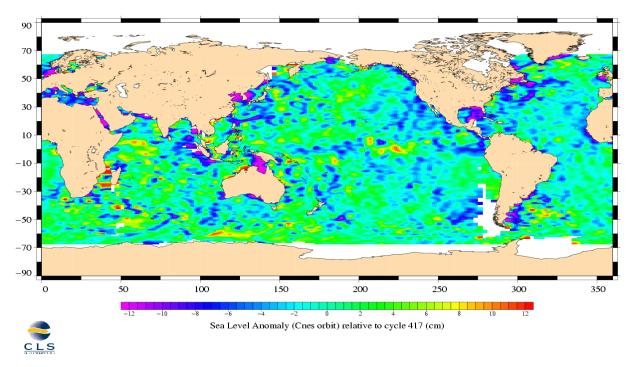


3.8 SSH variability

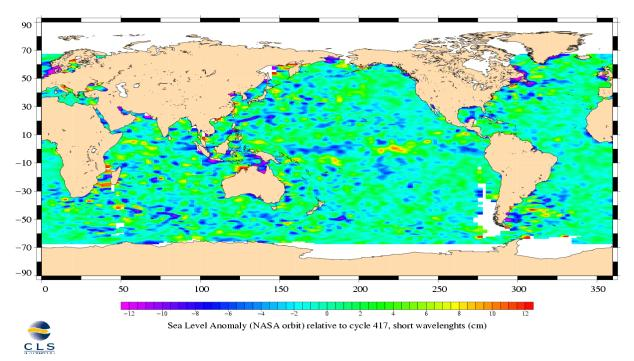
3.8.1 Sea Level Anomaly



TOPEX/Poseidon, cycle 418 Period : 19/01/2004 – 28/01/2004

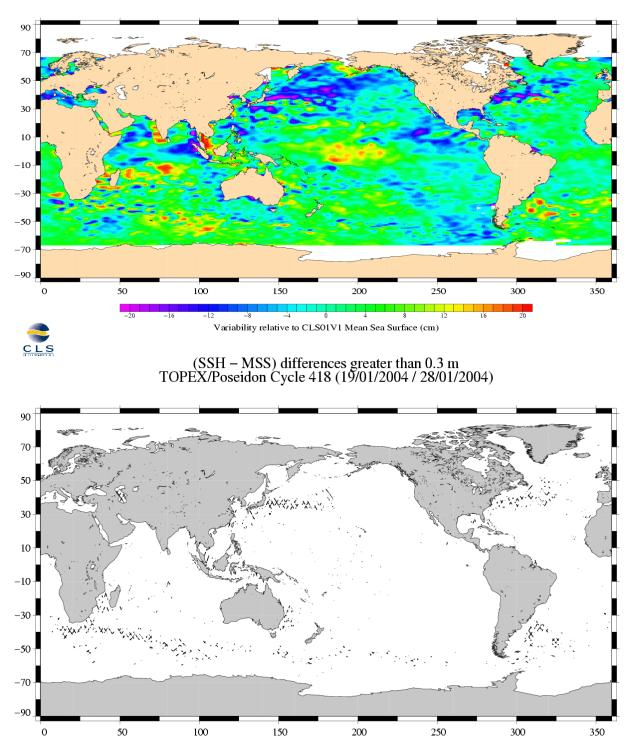


TOPEX/Poseidon, cycle 418 Period : 19/01/2004 – 28/01/2004



3.8.2 Comparison to a precise Mean Sea Surface

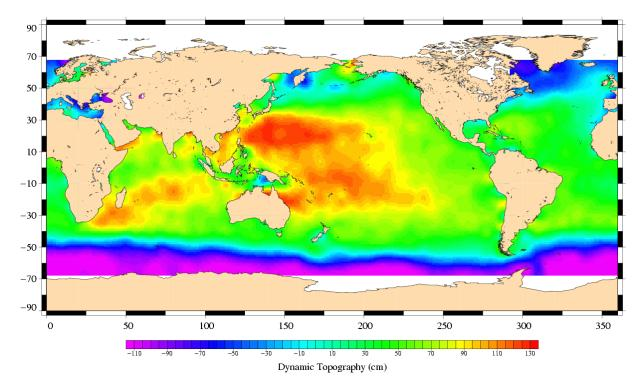
The CLS (2001) MSS model is used as a reference to compute SLA. The two following maps respectively show the map of Topex SLA relative to the MSS and differences higher than a 30 cm threshold (after centering the data). The latter figure shows that higher differences are located in high ocean variability areas, as expected.



TOPEX/Poseidon, cycle 418 Period : 19/01/2004 – 28/01/2004

TOPEX/Poseidon GDR Quality Assessment Report **Cycle 418** 19-01-2004 28-01-2004 SALP-RP-P2-EX-21072-CLS418 Page 28

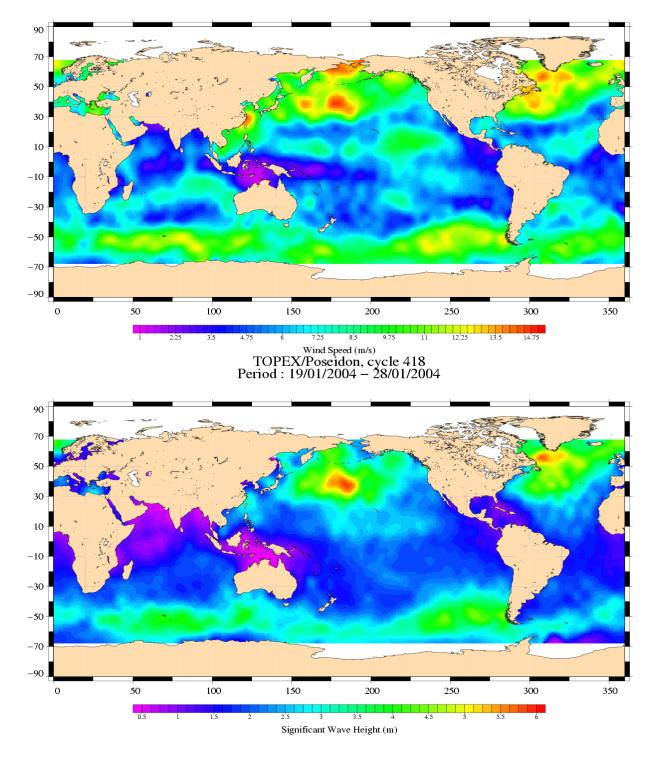
3.9 Dynamic topography





3.10 Wind and wave maps

These two figures show wind and wave estimations derived from 10 days of altimeter measurements.



TOPEX/Poseidon, cycle 418 Period : 19/01/2004 – 28/01/2004